

As seen on 🚔 realcrozetva.com

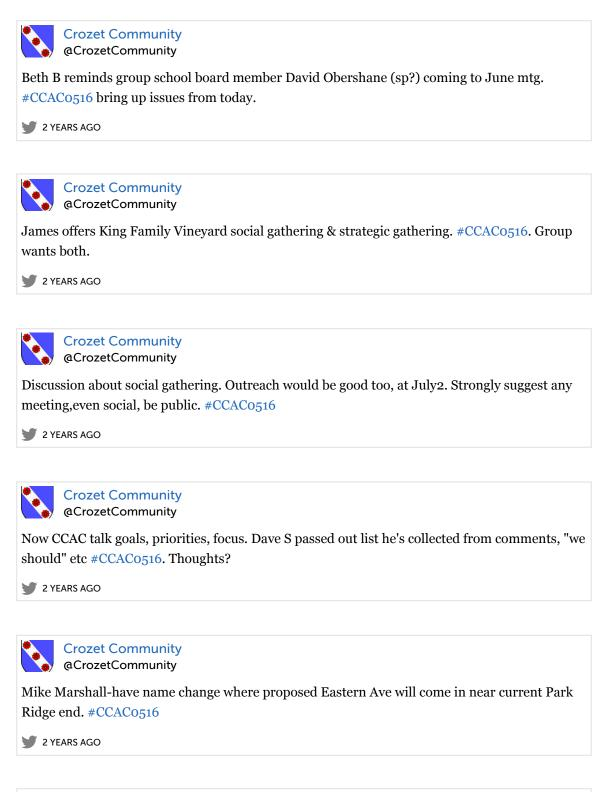
CCAC Meeting Recap - 18 May 2016

by 📷 Jim Duncan 2 years ago 212 Views 🗸



Also Milestone Partner at June mtg. Adjourned. #CCAC0516.

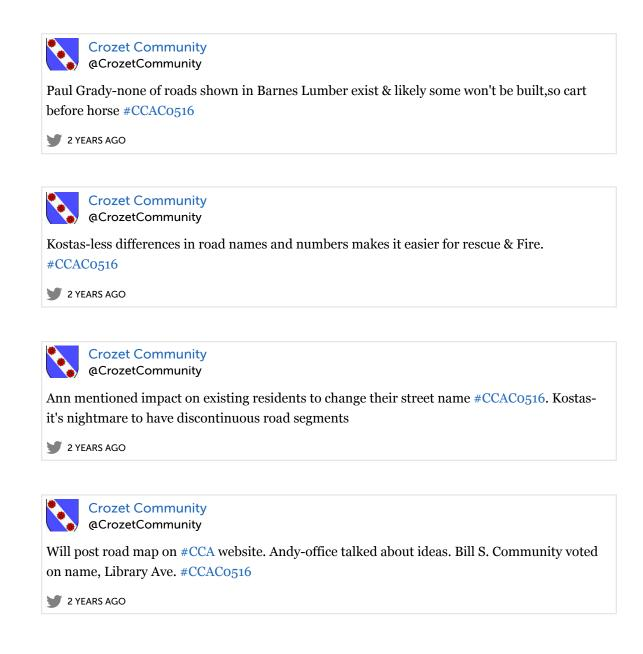
💓 2 YEARS AGO

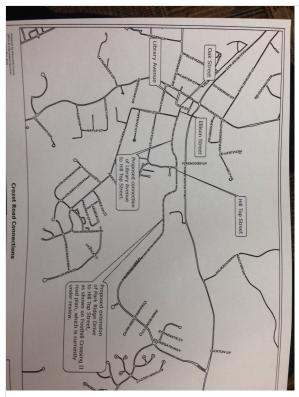




Park Ridge numbers start at 1100 at Three Notch'd & counts down to 900 at existing Park Ridge, so should have enough numbers. #CCAC0516

🔰 2 YEARS AGO





Andy Slack, County GIS specialist on naming Main Street. Have 1 name for entire road or 2 at intersection #CCAC0516 pic.twitter.com/80hRlk3SKK

CROZET COMMUNITY @CROZETCOMMUNITY · 2 YEARS AGO

Crozet Community @CrozetCommunity

Talk to other Advisory committees about this issue, someone to write resolution-Alice will do #CCAC0516

🔰 2 YEARS AGO



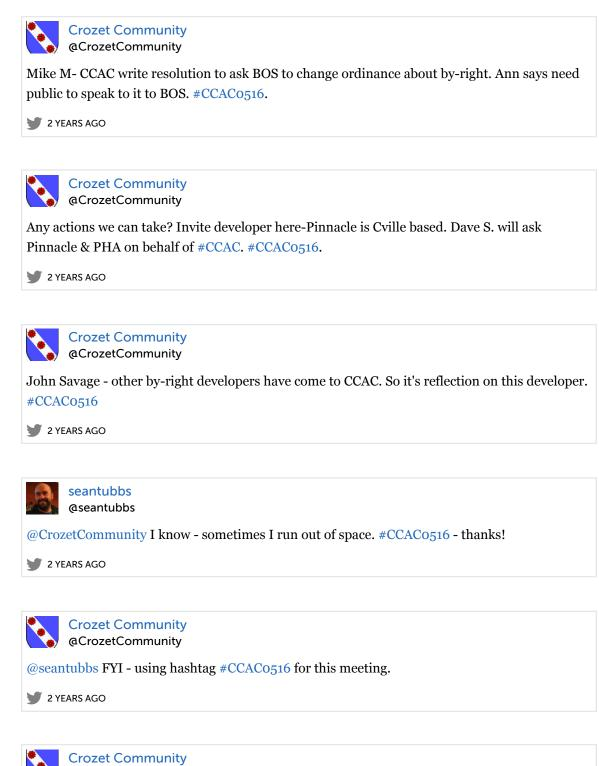
Mike Marshall - map shows this as R6 so why is density R1 allowed? If map used against us, then let's use it in our favor. #CCAC0516

💓 2 YEARS AGO



Resolution about unbuildable land can be use for density calculation needs to be changed. #CCAC0516. Stream impact also issue.

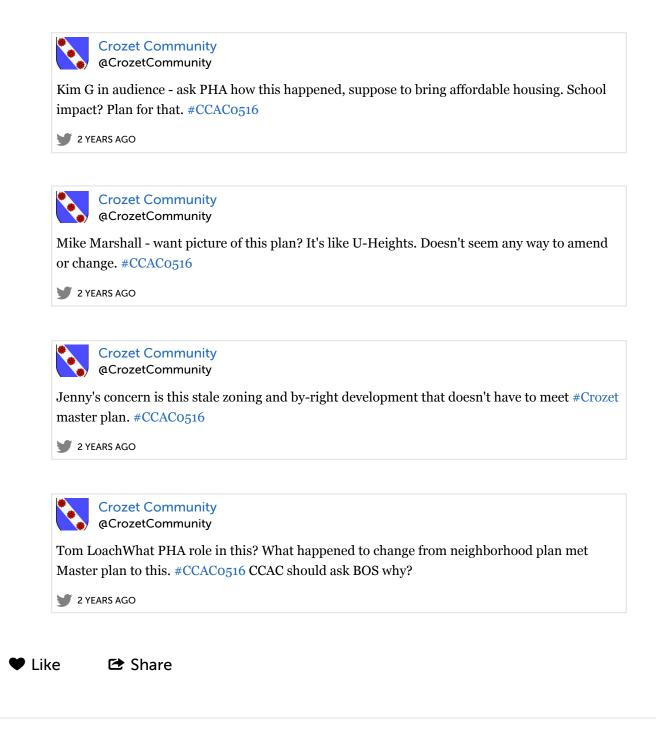
🖤 2 YEARS AGO



@CrozetCommunity

Kim G -let's learn from this-how to change use of unbuildable land in density calculation. #CCAC0516. Was tax credit used by PHA? Go to BOS

🔰 2 YEARS AGO



| Report Abuse About FAQ Blog Jobs API Terms Privacy |
|--|
|--|

© 2017 Storify